





# **024 RALLY TEMPORARY ROAD CLOSURES**

## WEDNESDAY 06<sup>th</sup> NOVEMBER TO SUNDAY 10<sup>th</sup> NOVEMBER 2024

#### **Service Park**

**Pohe Island Rd** - All of Pohe Island Rd and Car Park - as per application to WDC Venues & Events Team Period of closure from 8am Wednesday 06<sup>th</sup> to 8pm Sunday 10<sup>th</sup> November





















## WEDNESDAY 06<sup>th</sup> NOVEMBER 2024

### TESTING - WEDNESDAY 06 November 2024

#### HOSKING RD

From Paparoa Oakleigh Road to Walker Road. Testing will be organised by the Northland Car Club Inc. Period of Closure From 08:00 to 17:00hrs





















## FRIDAY 08<sup>th</sup> NOVEMBER 2024

#### SHAKEDOWN -

**POHE ISLAND WALKWAY** – as per application to WDC Venues & Events Team Period of Closure from 10am to 3pm Friday 08 November 2024



*Comments: (NOT a closure) The temporary traffic management required is a stop / go set up on Dave Culham Drive as indicated above. Traffic coming from both directions will be stopped for short intervals to allow rally cars to cross right from the end of the stage, on to Dave Culham Drive heading toward Riverside Drive.* 

















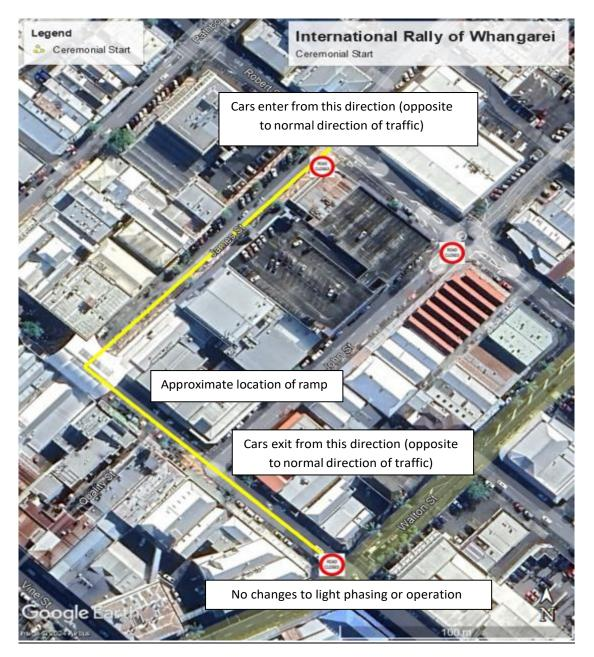


## FRIDAY 08<sup>th</sup> NOVEMBER 2024

#### CEREMONIAL START -

#### CAMERON STREET MALL

James Street, from Robert Street to Cameron Street John Street, from Robert Street to Cameron Street Cameron Street, from James Street to Walton Street Period of Closure: 3pm to 7pm Period of Closure from 15:00hrs to 19:00hrs











## SATURDAY 09th NOVEMBER 2024

#### HIKURANGI REFUEL & MEET THE DRIVERS

George Street, from Alfred Street to Hill Street (Alfred and Hill streets remain open) King Street, from George Street to Church Street Period of Closure: 07:30 - 15:00hrs Estimated Number of Cars: 60 Residents will have managed access during closure





















### SATURDAY 09th NOVEMBER 2024

#### SS 1 & 5 HELENA – AS PER MAP

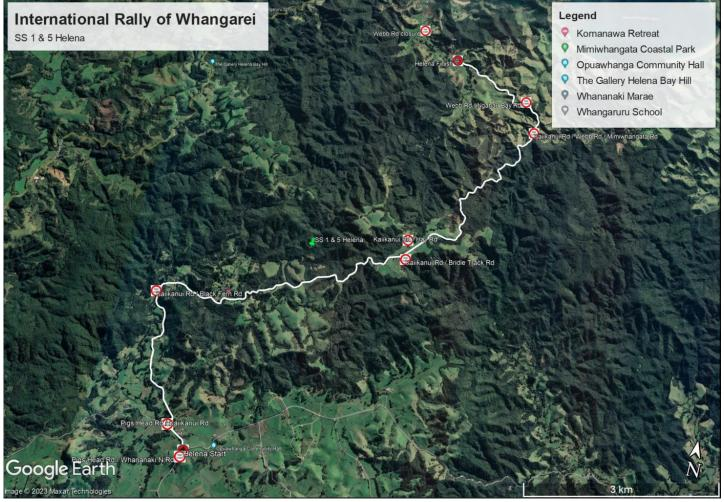
**Pigs Head Road** from the intersection of Whananaki Rd to the Bridge at Kaiikanui Rd Intersection **Kaiikanui Road** from Pigs Head Road to the intersection of Webb Road & Mimiwhangata Road

- including intersection/s with
  - Black Fern Grove (No Exit)
  - Bridie Track Road (No Exit)
  - Hay Road (No Exit)

*Webb Road* from the intersection of Kaiikanui Road & Mimiwhangata Road to gate number 206 Webb Road (opposite the sheds)

- including intersection/s with
  - Ngahau Bay Road (No Exit)

Period of Closure: 05:10 – 9:25hrs and 10:25 – 14:40hrs Estimated Number of Cars: 60



















#### **SATURDAY 09 NOMEMBER 2024**

#### SS 2 & 6 AKERAMA – AS PER MAP

Tapuhi Road from 184 Tapuhi Road to Monument Road

- including intersection/s with
  - Waiotu Block Road
  - Morgans Road (No Exit)

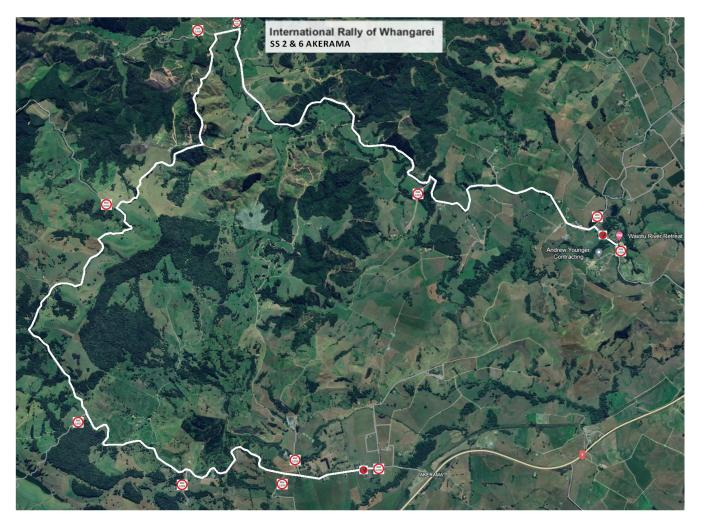
#### Monument Road from Tapuhi Road to Akerama Road

- including intersection/s with
  - Tahiwi Road (No Exit)
  - Hayters Road (No Exit)

Akerama Road to the intersection with Russek Road

including intersection/s with
 o Haile Road (No Exit)

Period of Closure: 06:30 – 09:25hrs and 11:25 – 15:25hrs Estimated Number of Cars: 60



















#### SATURDAY 09<sup>th</sup> NOVEMBER 2024

#### SS 3 & 7 CROWS NEST - AS PER MAP

Crows Nest Road from SH 1 to Paiaka Road Paiaka Road from Crows Nest Road to Browns Road

- including intersection/s with
   Wallace Road (No Exit)
  - Rusk Road

Browns Road from Paiaka Road to Oetzmans Road

- Oetzmans Road from Browns Road to Maromaku-Towai Road
  - including intersection/s with

     Bolero Road (No Exit)
- Maromaku Towai Road from Oetzmens Road to Marlow Road

Period of Closure 07:40 – 11:40hrs and 12:55 – 16:40hrs Estimated Number of Cars: 60















PO Box 62021, Sylvia Park, Auckland 1644, New Zealand E:info@rallynz.org.nz P: +64 9 276 0882







## SATURDAY 09<sup>th</sup> NOVEMBER 2024

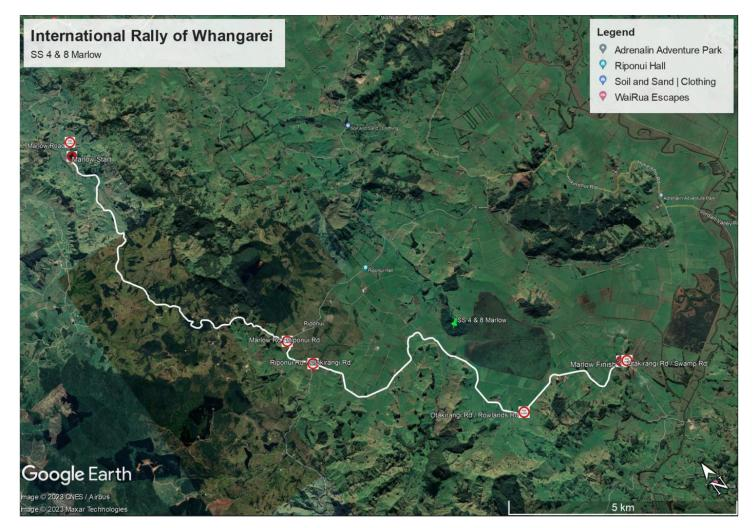
#### SS 4 & 8 MARLOW – AS PER MAP

Marlow Road from House 926 to the District Boundary with WDC From the District Boundary on Marlow Road to Riponui Road Riponui Road from Marlow Road to Otakairangi Road Otakairangi Road from Riponui Road to Swamp Road

including intersection/s with

• Rowlands Road (No Exit)

Period of Closure 07:55 – 12:10hrs and 13:10 – 16:55hrs Estimated Number of Cars: 60





















## SATURDAY 09th NOVEMBER 2024

#### SSS9 & SSS10 POHE ISLAND

*Te Matau a Pohe Bridge Pohe Island Walkway Dave Culham Drive* from Port Road to Riverside Drive.

Period of Closure from 14:00 to 22:00hrs 22:00 Bridge Reopens



















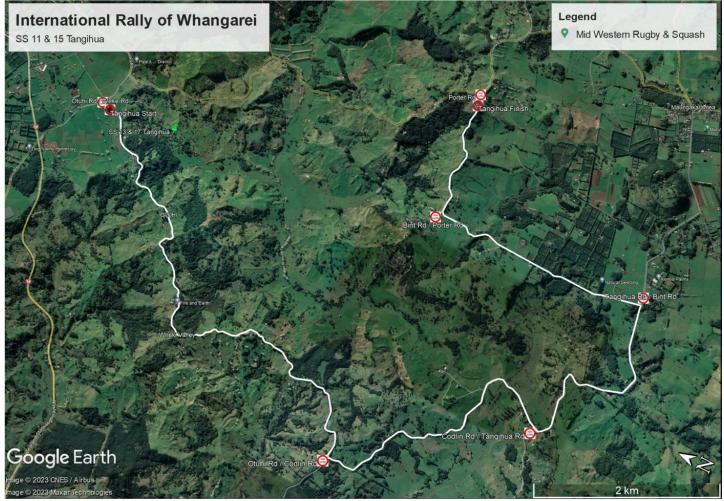


## SUNDAY 10<sup>TH</sup> NOVEMBER 2024

#### SS11 & 15 OTUHI – AS PER MAP

Otuhi Rd from SH14 to Codlin Road Codlin Rd from Otuhi Road to Tangihua Road Tangihua Road from Codlin Road to Bint Road Bint Road from Tangihua Road to Porter Road Porter Road from Bint Road to Snooks Road

Period of Closure: 05:30 to 15:00hrs Estimated Number of Cars :60





















#### SUNDAY 10<sup>TH</sup> NOVEMBER 2024

#### SS 12 & 16 WAIOTIRA – AS PER MAP

Ararua Road from Mititai Road to Hartnell Road

including intersection/s with
 Wood Street (No Exit)

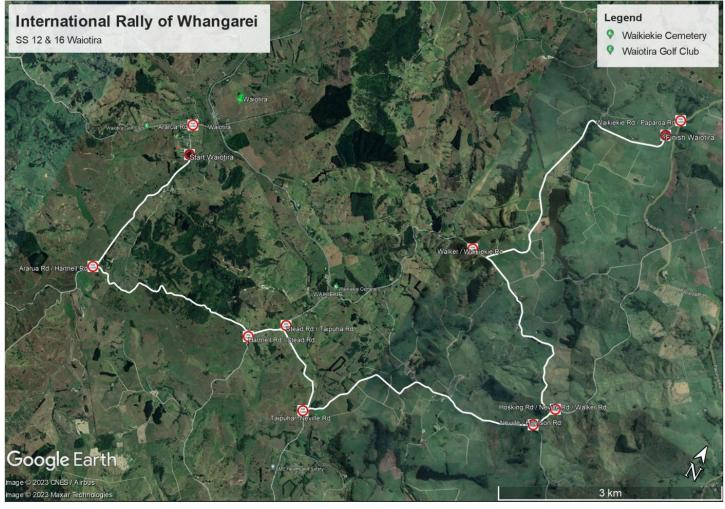
Hartnell Road from Ararua Road to Stead Road Stead Road Hartnell Road to Taipuha Road Taipuha Road from Stead Road to Neville Road Neville Road from Taipuha Road to Hosking Road

including intersection/s with

Harrison Road

Hosking Road closed at intersection of Neville Road and Walker Road Walker Road from Hosking Road to Waikiekie North Road Waikiekie North Road from Walker Road to Paparoa Road

Period of Closure: 06:00 – 15:00 Estimated Number of Cars: 60











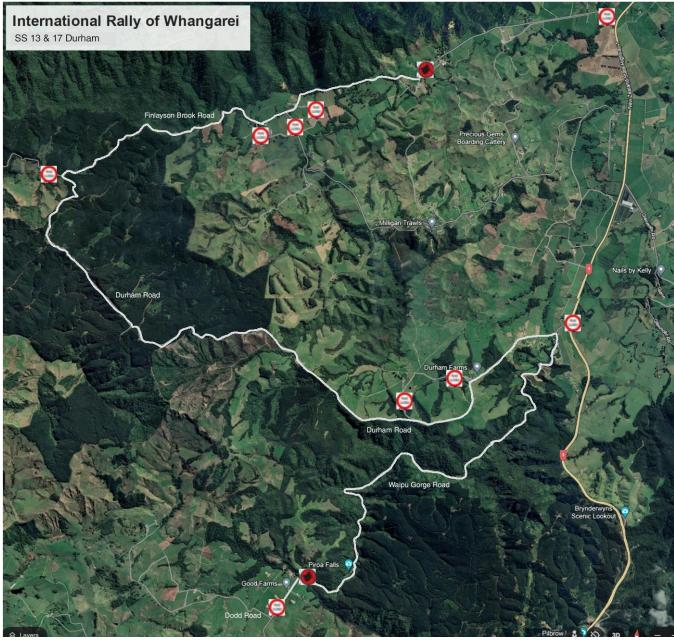
## SUNDAY 10<sup>TH</sup> NOVEMBER 2024

#### SS 13 & 17 DURHAM – AS PER MAP

Waipu Gorge Road from Whangārei District Council Waipu Gorge Road Boundary to SH1 Durham Road from Waipu Gorge Road to Finlayson Brook Road Finlayson Brook Road from Durham Road tor SH1

including intersection/s with
 o Brooks Road

Period of Closure: 07:30 – 16:00hrs Estimated Number of Cars: 60















PO Box 62021, Sylvia Park, Auckland 1644, New Zealand E:info@rallynz.org.nz P: +64 9 276 0882







#### SUNDAY 10<sup>TH</sup> NOVEMBER 2024

#### SS14 & 18 WAIPU CAVES – AS PER MAP

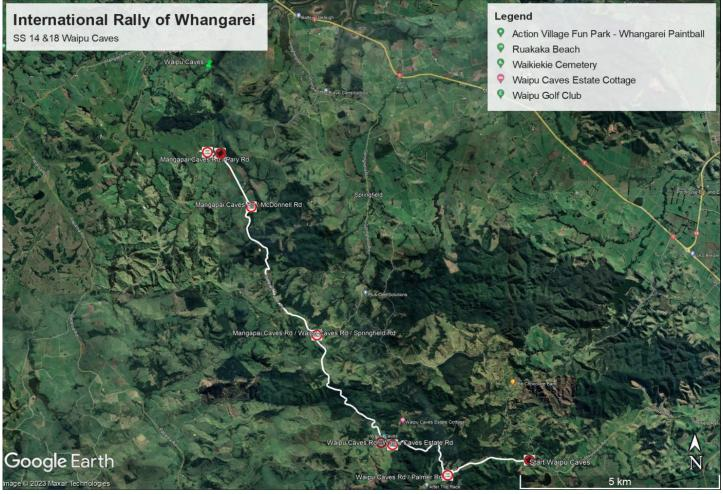
Waipu Caves Road from 878 Waipu Caves Road to intersection of Mangapai Caves Road & Springfield Road

- including intersection/s with
  - Short Lane (No Exit)
  - Palmer Road (No Exit)
  - Waipu Caves Estate Drive (No Exit)
  - Boyd Road (No Exit)

*Mangapai Caves Rd* from the intersection of Waipu Caves Road & Springfield Road to the intersection of Graham Road & Mangapai Caves Road

- including intersection/s with
  - Rountree Road (No Exit)
  - McDonnell Road (No Exit)
  - Ngatoka Road (No Exit)
  - Parry Road (No Exit)

Period of Closure: 08:00 – 17:00hrs Estimated Number of Cars: 60

















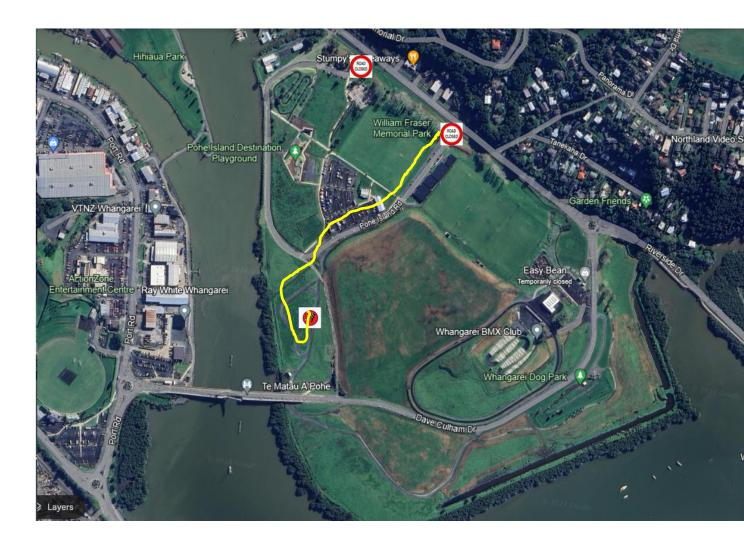


## SUNDAY 10<sup>TH</sup> NOVEMBER 2024

#### **CEREMONIAL FINISH**

**POHE ISLAND WALKWAY** – as per application to WDC Venues & Events Team Ceremonial finish will be on the jump on Pohe Island. The cars will drive in and park up, then go over the ramp.

Period of Closure from 14:00 to 18:00hrs Sunday 10<sup>th</sup> November 2024













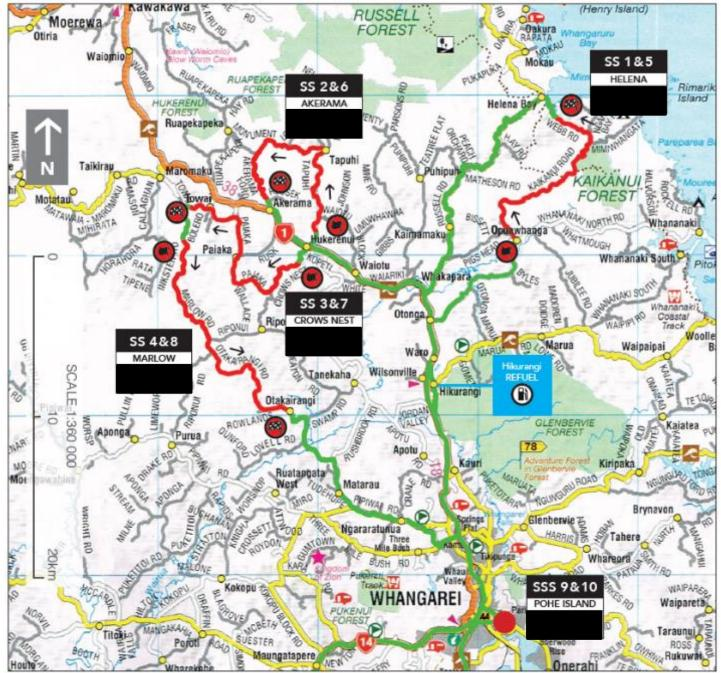








## 2 - PROPOSED ROAD CLOSURE MAPS – DAY ONE



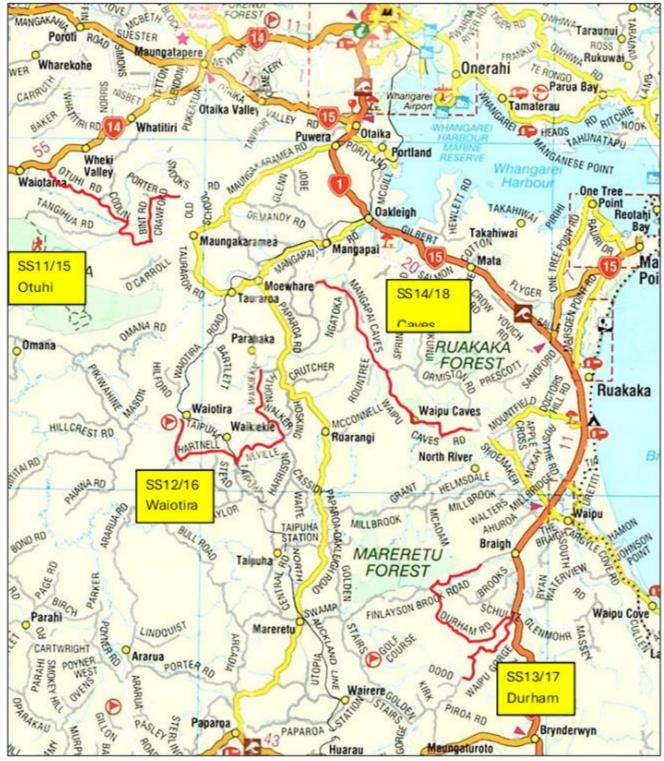








## 3 - PROPOSED ROAD CLOSURE MAPS – DAY TWO











# 4 - EVENT SCHEDULE – DAY ONE (draft)

| 50   | INTERNATIONAL RALLY OF WHANGAREI – Day One   | Distances |                                |                                | V2 2407                                      |  | <b>—</b> |
|--|--|-----------|--------------------------------|--------------------------------|--|--|----------|
| ic .   | Location   |           |                                | Tabal                          | Target                                       | 1 <sup>st</sup> Car                                |          |
| 5  |  | SS        | Liaison                        | Total                          | Times  | Due  |          |
| HAKEL  | DOWN   |           |                                | Frida                          | ay 8 Nove                                    | mber 2024  |          |
| с  | Service Park Pohe island<br>Shakedown Pohe island  |           | 0.01                           | 0.01                           |  | 17.55  |          |
| D  | Shakedown Pohe Island  | 1.13      | 1.21                           | 0.01<br>2.34                   |  | 12.55<br>13.00                                     |          |
| 0  | Service Park Pohe Island   | 1.15      | 1.21                           | 2.34                           |  | 15.00  |          |
|  |  |           | 4.33                           |                                |  |  | -        |
| D tota   | IIS<br>IONIAL START  | 1.13      | 1.22                           | 2.35                           | y 8 <sup>th</sup> Nove                       |  |          |
| EREM   | Ceremonial Start - Cameron Street  |           |                                | Frida                          | y a nove                                     | 17:30  |          |
|  | Ceremonial Start - Cameron Street  | _         |                                |                                |  | 17:50  | ⊢        |
|  |  |           |                                | Catuada                        | n oth survey                                 |  |          |
|  | EG 1 SECTIONS 1 & 2  |           |                                | Saturda                        | y 9 <sup>th</sup> Nove                       |  |          |
| )  | Start – Pohe Island  |           | I                              |                                |  | 6:00   |          |
| 8A1  | Refuel at Building and Fire, Kioreroa Rd   | ()        | 1                              |                                |  |  |          |
|  | Distance to next refuel – RA2  | (28.75)   | (91.06)                        | (119.81)                       |  |  |          |
|  |  |           | 38.00                          | 38.00                          | 0:45   | 06:45  | -        |
| 51   | Helena 1   | 13.56     |                                |                                | 0:03   | 06:48  | ł        |
|  |  |           | 32.55                          | 46.11                          | 0:50   | 07:38  |          |
| 52   | Akerama 1  | 15.19     |                                |                                | 0:03   | 07:41  |          |
| A.   | Hikurangi Regroup/Refuel & Meet the Drivers IN*  | _         | 20.51                          | 35.70                          | 0:40   | 08:21  |          |
| 2B   | Hikurangi Regroup/Refuel & Meet the Drivers OUT  |           |                                |                                | 0:15   | 08:36  |          |
| RAZ  | Remote Refuel at Hikurangi   |           |                                |                                |  |  |          |
|  | Distance to next refuel – RA3  | (35.73)   | (49.81)                        | (85.54)                        |  |  |          |
| ;  |  |           | 18.44                          | 18.44                          | 0:25   | 09:01  |          |
| 53   | Crows Nest 1   | 16.07     |                                |                                | 0:03   | 09:04  |          |
| Ļ  |  |           | 2.47                           | 18.54                          | 0:25   | 09:29  |          |
| 54   | Marlow 1   | 19.66     |                                |                                | 0:03   | 09:32  | 1        |
| IA.  | Parc Fermé IN  |           | 26.41                          | 46.07                          | 0:50   | 10:22  | 1        |
| lВ   | Parc Fermé OUT /Flexi Service IN   |           |                                |                                |  |  | 1        |
|  | Flexi Service A – Pohe Island  | (64.48)   | (138.38)                       | (202.86)                       | 0:20   |  | Г        |
| 1C   | Flexi Service A OUT/Parc Fermé IN  |           | <u> </u>                       |                                |  |  |          |
| 1D   | Parc Fermé OUT   |           |                                |                                |  | 11:12  | 1        |
|  | Refuel at Building and Fire, Kioreroa Rd   |           | •                              |                                |  | · · · · · ·  | 1        |
| RA3  | Distance to next refuel – RA4  | (28.75)   | (93.67)                        | (122.42)                       |  |  |          |
| ;  |  |           | 38.00                          | 38.00                          | 0:45   | 11:57  | 1        |
| 555  | Helena 2   | 13.56     |                                | 20.00                          | 0:03   | 12:00  |          |
| 5  |  | 10.00     | 32.55                          | 46.11                          | 0:50   | 12:50  | 1        |
| 556  | Akerama 2  | 15.19     | 32.33                          | 40.11                          | 0:03   | 12:53  | 1        |
| 5A   | Hikurangi Regroup/Refuel & Meet the Drivers IN*  | 15.15     | 20.51                          | 35.70                          | 0:40   | 13:33  |          |
| 5B   | Hikurangi Regroup/Refuel & Meet the Drivers OUT  |           | 20.51                          | 35.70                          | 0:15   | 13:48  |          |
| 90   | Remote Refuel at Hikurangi   |           | I                              |                                | 0.15   | 15.48  |          |
| RA4  | Distance to next refuel – RA5  | (28.02)   | (50.47)                        | 107.70)                        |  |  |          |
|  | Distance to flext reider – RAS   | (38.03)   | (59.17)                        | (97.20)                        | 0.05   | 44.47  |          |
| ·  |  |           | 18.44                          | 18.44                          | 0:25   | 14:13  | ł        |
| 57   | Crows Nest 2   | 16.07     |                                | 48.51                          | 0:03   | 14:16  |          |
| 3  | Markey B   |           | 2.47                           | 18.54                          | 0:25   | 14:41  |          |
| 58   | Marlow 2   | 19.66     |                                |                                | 0:03   | 14:44  |          |
| BA.  | Parc Fermé IN  |           | 26.41                          | 46.07                          | 0:50   | 15:34  |          |
|  |  | 1         |                                |                                |  |  |          |
| 3B   | Parc Fermé OUT / Flexi Service IN  |           | 8                              | Anna C                         |  |  |          |
|  | Flexi Service B – Pohe Island  | (64.48)   | (138.38)                       | (202.86)                       | 0:45   |  | L        |
|  | Flexi Service B – Pohe Island<br>Flexi Service OUT/ Parc Ferme In  |           |                                |                                | 0:45   |  |          |
| с  | Flexi Service B – Pohe Island<br>Flexi Service OUT/ Parc Ferme In<br>Leg 1 Totals  | (64.48)   | (138.38)<br>276.76             | (202,86)<br>405,72             | 0:45   |  |          |
| c<br>D   | Flexi Service B – Pohe Island<br>Flexi Service OUT/ Parc Ferme In  |           | 276.76                         | 405.72                         | 0:45   | 17:04  |          |
| ic<br>iD   | Flexi Service B – Pohe Island<br>Flexi Service OUT/ Parc Ferme In<br>Leg 1 Totals  |           |                                |                                | 0:45   | 17:04<br>17:12                                     |          |
| iC<br>ID   | Flexi Service B – Pohe Island<br>Flexi Service OUT/ Parc Ferme In<br>Leg 1 Totals  |           | 276.76                         | 405.72                         |  |  |          |
| IC<br>ID<br>ISS9   | Flexi Service B – Pohe Island<br>Flexi Service OUT/ Parc Ferme In<br>Leg 1 Totals<br>Parc Ferme Out  | 128.96    | 276.76                         | 405.72                         | 0:08   | 17:12  |          |
| 8C<br>8D<br>9<br>8 <b>559</b><br>9A  | Flexi Service B – Pohe Island<br>Flexi Service OUT/ Parc Ferme In<br>Leg 1 Totals<br>Parc Ferme Out<br>Pohe Island 1   | 128.96    | 276.76<br>3.90                 | 405.72                         | 0:08   | 17:12<br>17:15                                     |          |
| 38<br>30<br>30<br>35<br>35<br>35<br>36<br>36<br>36<br>36<br>36<br>36<br>36<br>36<br>36<br>36<br>36<br>36<br>36 | Flexi Service B – Pohe Island<br>Flexi Service OUT/ Parc Ferme In<br>Leg 1 Totals<br>Parc Ferme Out<br>Pohe Island 1<br>Neutralisation In* Te Matau ā Pohe   | 128.96    | 276.76<br>3.90                 | 405.72                         | 0:08<br>0:03<br>0:10                         | 17:12<br>17:15<br>17:25                            |          |
| C<br>D<br>SSS9<br>A<br>B<br>0  | Flexi Service B – Pohe Island<br>Flexi Service OUT/ Parc Ferme In<br>Leg 1 Totals<br>Parc Ferme Out<br>Pohe Island 1<br>Neutralisation In* Te Matau ā Pohe   | 128.96    | 276.76<br>3.90<br>3.90         | 405.72<br>3.90<br>5.18         | 0:08<br>0:03<br>0:10<br>1:00<br>0:10         | 17:12<br>17:15<br>17:25<br>18:25<br>18:35          |          |
| 8C<br>8D<br>9<br>9<br>9<br>9<br>9<br>9<br>9<br>9<br>9<br>9<br>9<br>9<br>9<br>9<br>9<br>9<br>9<br>9             | Flexi Service B – Pohe Island         Flexi Service OUT/ Parc Ferme In         Leg 1 Totals         Parc Ferme Out         Pohe Island 1         Neutralisation In* Te Matau â Pohe         Neutralisation Out         Pohe Island 2 | 128.96    | 276.76<br>3.90<br>3.90         | 405.72<br>3.90<br>5.18<br>0.10 | 0:08<br>0:03<br>0:10<br>1:00<br>0:10<br>0:03 | 17:12<br>17:15<br>17:25<br>18:25<br>18:35<br>18:38 |          |
| C<br>D<br>SS9<br>A<br>B<br>0<br>SS10   | Flexi Service B – Pohe Island<br>Flexi Service OUT/ Parc Ferme In<br>Leg 1 Totals<br>Parc Ferme Out<br>Pohe Island 1<br>Neutralisation In* Te Matau ā Pohe<br>Neutralisation Out   | 128.96    | 276.76<br>3.90<br>3.90<br>0.10 | 405.72<br>3.90<br>5.18         | 0:08<br>0:03<br>0:10<br>1:00<br>0:10         | 17:12<br>17:15<br>17:25<br>18:25<br>18:35          |          |



















# 5 - EVENT SCHEDULE – DAY TWO (draft)

| TO  | INTERNATIONAL RALL  |   |  | Total   | Target                               | 1 <sup>st</sup> Car  |           |
|---|---|---|--|---|--------------------------------------|--|-----------|
| TC  | Location  | SS  | Liaison  |   | Target                               |  |           |
| 55  |   | Dist.                                       | Dist.  | Dist.   | Time                                 | Due<br>ember 2024  |           |
|   | SECTIONS 4 & 5  |   |  | Sunda   | ay to Now                            |  |           |
| 108   | Parc Fermé OUT Porowini Ave   |   |  |   | 0.00                                 | 06:00  | 1         |
| 10C   | Service C IN  | (   | 3.58   | 3.58  | 0:06                                 | 06:06  |           |
|   | Service C – Pohe Island   | (2.56)                                      | (15.38)  | (17.94)   | 0:16                                 |  | -         |
| 10D   | Service C OUT   |   |  |   |                                      | 06:22  |           |
| RA 5  | Refuel at Building and Fire, Kioreroa Rd  |   |  |   |                                      |  |           |
|   | Distance to next refuel – RA6   | (13.80)                                     | (45.76)  | (59.56)   |                                      |  | •         |
| 11  |   |   | 27.20  | 27.20   | 0:40                                 | 07:02  | 1.5       |
| 55 11   | Otuhi 1   | 13.80                                       |  |   |                                      | 07:05  |           |
| RA 6  | Remote Refuel at Waiotira   |   |  |   |                                      |  |           |
|   | Distance to next refuel RA7   | (53.50)                                     | (47.22)  | (100.72)  |                                      |  |           |
| 12  |   |   | 19.00  | 32.80   | 0:38                                 | 07:43  | -         |
| SS 12   | Waiotira 1  | 16.40                                       |  |   |                                      | 07:46  | 4         |
| 13  |   |   | 46.60  | 63.00   | 1:10                                 | 08:56  |           |
| 5513  | Durham1   | 21.30                                       |  |   |                                      | 08:59  | -         |
| 14  |   |   | 10.90  | 32.20   | 0:35                                 | 09:34  | 4         |
| SS 14   | Waipu Caves 1   | 15.80                                       |  |   |                                      | 09:37  |           |
| 14A   | Parc Fermé IN   |   | 22.60  | 38.40   | 0:42                                 | 10:19  |           |
| 148   | Parc Fermé OUT / Flexi Service IN   |   |  |   |                                      |  |           |
|   | Flexi Service D – Pohe Island   | (67.30)                                     | (126.30)   | (193.60)  | 0:30                                 |  |           |
| 14C   | Flexi Service OUT / Parc Fermé IN   |   |  |   |                                      |  |           |
| 14D   | Parc Fermé OUT  |   |  |   |                                      | 11:20  |           |
| RA 7  | Refuel at Building and Fire, Kioreroa Rd  |   |  |   |                                      |  |           |
| КА /  | Distance to next refuel – RA8   | (13.80)                                     |  | (mm mm)   |                                      |  |           |
|   | Distance to hexchender - road   | (15.80)                                     | (45.76)  | (59.56)   |                                      |  |           |
| 15  | Distance to next render - roo   | (15.80)                                     | (45.76)<br>27.20   | (59.56)<br>27.20  | 0:40                                 | 12:00  |           |
| 15<br>55 15   | Otuhi 2   | 13.80                                       |  |   | 0:40                                 | 12:00<br>12:03   |           |
| SS 15   |   |   |  |   | 0:40                                 |  |           |
|   | Otuhi 2   |   |  |   | 0:40                                 |  |           |
| SS 15   | Otuhi 2<br>Remote Refuel at Waiotira  | 13.80                                       | 27.20  | 27.20   | 0:40                                 |  |           |
| SS 15<br>RA 8   | Otuhi 2<br>Remote Refuel at Waiotira  | 13.80                                       | 27.20  | 27.20   |                                      | 12:03  | rtion E   |
| SS 15<br>RA 8<br>16   | Otuhi 2<br>Remote Refuel at Waiotira<br>Distance to Finish  | 13.80<br>(53.50)                            | 27.20  | 27.20   |                                      | 12:03<br>12:41   |           |
| SS 15<br>RA 8<br>16<br>SS 16                                      | Otuhi 2<br>Remote Refuel at Waiotira<br>Distance to Finish  | 13.80<br>(53.50)                            | 27.20<br>(47.22)<br>19.00  | 27.20<br>(100.72)<br>32.80  | 0:38                                 | 12:03<br>12:41<br>12:44  | Cartion 5 |
| SS 15<br>RA 8<br>16<br>SS 16<br>17                                | Otuhi 2<br>Remote Refuel at Waiotira<br>Distance to Finish<br>Waiotira 2  | 13.80<br>(53.50)<br>16.40                   | 27.20<br>(47.22)<br>19.00  | 27.20<br>(100.72)<br>32.80  | 0:38                                 | 12:03<br>12:41<br>12:44<br>13:54   |           |
| SS 15<br>RA 8<br>16<br>SS 16<br>17<br>SS 17                       | Otuhi 2<br>Remote Refuel at Waiotira<br>Distance to Finish<br>Waiotira 2  | 13.80<br>(53.50)<br>16.40                   | 27.20<br>(47.22)<br>19.00<br>46.60                               | 27.20<br>(100.72)<br>32.80<br>63.00                               | 0:38<br>1:10                         | 12:03<br>12:41<br>12:44<br>13:54<br>13:57  |           |
| 55 15<br>PAG<br>16<br>55 16<br>17<br>55 17<br>18<br>5518          | Otuhi 2<br>Remote Refuel at Waiotira<br>Distance to Finish<br>Waiotira 2<br>Durham 2<br>Waipu Caves 2   | 13.80<br>(53.50)<br>16.40<br>21.30          | 27.20<br>(47.22)<br>19.00<br>46.60<br>10.90                      | 27.20<br>(100.72)<br>32.80<br>63.00<br>32.20                      | 0:38<br>1:10<br>0:35                 | 12:03<br>12:41<br>12:44<br>13:54<br>13:57<br>14:32<br>14:35                            | Cartina 6 |
| SS 15<br>RA 8<br>16<br>SS 16<br>17<br>SS 17<br>18                 | Otuhi 2<br>Remote Refuel at Waiotira<br>Distance to Finish<br>Waiotira 2<br>Durham 2<br>Waipu Caves 2<br>Service E IN *   | 13.80<br>(53.50)<br>16.40<br>21.30<br>15.80 | 27.20<br>(47.22)<br>19.00<br>46.60<br>10.90<br>22.60             | 27.20<br>(100.72)<br>32.80<br>63.00<br>32.20<br>38.40             | 0:38<br>1:10<br>0:35<br>0:42         | 12:03<br>12:41<br>12:44<br>13:54<br>13:57<br>14:32                                     | Cartion E |
| SS 15<br>RA 8<br>16<br>SS 16<br>17<br>SS 17<br>18<br>SS 18<br>18A | Otuhi 2<br>Remote Refuel at Waiotira<br>Distance to Finish<br>Waiotira 2<br>Durham 2<br>Waipu Caves 2<br>Service E IN *<br>Service E- Pohe Island   | 13.80<br>(53.50)<br>16.40<br>21.30          | 27.20<br>(47.22)<br>19.00<br>46.60<br>10.90                      | 27.20<br>(100.72)<br>32.80<br>63.00<br>32.20                      | 0:38<br>1:10<br>0:35                 | 12:03<br>12:41<br>12:44<br>13:54<br>13:57<br>14:32<br>14:35<br>15:17                   |           |
| SS 15<br>RA 8<br>16<br>SS 16<br>17<br>SS 17<br>18<br>SS 18<br>18A | Otuhi 2<br>Remote Refuel at Waiotira<br>Distance to Finish<br>Waiotira 2<br>Durham 2<br>Waipu Caves 2<br>Service E IN *<br>Service E – Pohe Island<br>Service E OUT / Finish Holding Area IN *                        | 13.80<br>(53.50)<br>16.40<br>21.30<br>15.80 | 27.20<br>(47.22)<br>19.00<br>46.60<br>10.90<br>22.60<br>(126.30) | 27.20<br>(100.72)<br>32.80<br>63.00<br>32.20<br>38.40<br>(193.60) | 0:38<br>1:10<br>0:35<br>0:42<br>0:10 | 12:03<br>12:41<br>13:54<br>13:57<br>14:32<br>14:35<br>15:17<br>15:27                   |           |
| 55 15<br>PAG<br>16<br>55 16<br>17<br>55 17<br>18<br>5518          | Otuhi 2<br>Remote Refuel at Waiotira<br>Distance to Finish<br>Waiotira 2<br>Durham 2<br>Waipu Caves 2<br>Service E IN *<br>Service E – Pohe Island<br>Service E OUT / Finish Holding Area IN *<br>Ceremonial Finish – | 13.80<br>(53.50)<br>16.40<br>21.30<br>15.80 | 27.20<br>(47.22)<br>19.00<br>46.60<br>10.90<br>22.60             | 27.20<br>(100.72)<br>32.80<br>63.00<br>32.20<br>38.40             | 0:38<br>1:10<br>0:35<br>0:42         | 12:03<br>12:41<br>12:44<br>13:54<br>13:57<br>14:32<br>14:35<br>15:17<br>15:27<br>15:33 |           |
| SS 15<br>RA 8<br>16<br>SS 16<br>17<br>SS 17<br>18<br>SS 18<br>18A | Otuhi 2<br>Remote Refuel at Waiotira<br>Distance to Finish<br>Waiotira 2<br>Durham 2<br>Waipu Caves 2<br>Service E IN *<br>Service E – Pohe Island<br>Service E OUT / Finish Holding Area IN *                        | 13.80<br>(53.50)<br>16.40<br>21.30<br>15.80 | 27.20<br>(47.22)<br>19.00<br>46.60<br>10.90<br>22.60<br>(126.30) | 27.20<br>(100.72)<br>32.80<br>63.00<br>32.20<br>38.40<br>(193.60) | 0:38<br>1:10<br>0:35<br>0:42<br>0:10 | 12:03<br>12:41<br>13:54<br>13:57<br>14:32<br>14:35<br>15:17<br>15:27                   |           |

| TOTALS OF THE RALLY                           | SS     | Liaison | Total  | *%    |
|---|--------|---------|--------|-------|
| Leg 1 – Saturday 9th November                 | 128.96 | 276.76  | 405.72 | 31.79 |
| Sections 1 & 2                                |        |         |        |       |
| Leg 2 – Saturday Evening/Sunday 10th November | 137.16 | 269.37  | 406.53 | 33.74 |
| Sections 3,4 & 5                              |        |         |        |       |
| Total – 18 55                                 | 266.12 | 546.13  | 812.25 | 32.76 |









